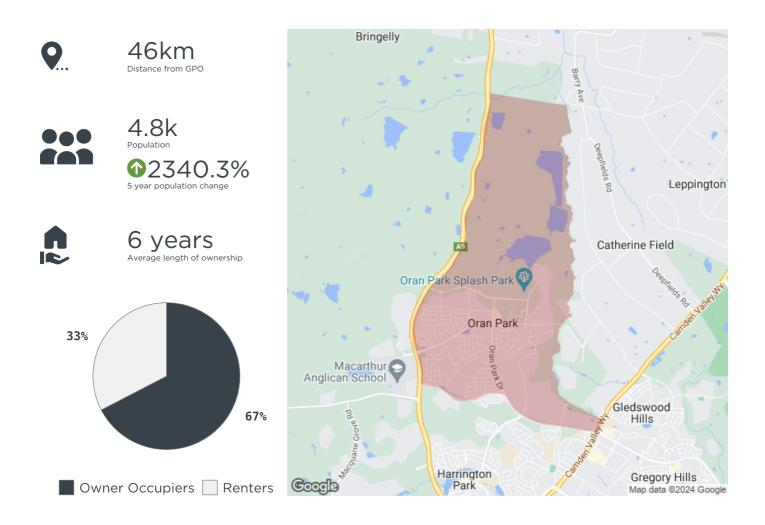
SUBURB REPORT Professionals

Oran Park NSW 2570

Email: steve.diggins@professionalsnarellan.com.au Phone: 02 4623 0380

CoreLogic



The size of Oran Park is approximately 13.3 square kilometres. It has 5 parks covering nearly 0.6% of total area. The population of Oran Park in 2011 was 196 people. By 2016 the population was 4,783 showing a population growth of 2340.3% in the area during that time. The predominant age group in Oran Park is 30-39 years. Households in Oran Park are primarily couples with children and are likely to be repaying \$2400 - \$2999 per month on mortgage repayments. In general, people in Oran Park work in a professional occupation. In 2011, 58.3% of the homes in Oran Park were owner-occupied compared with 62.8% in 2016. Currently the median sales price of houses in the area is \$1,080,000.

| Total dwellings | Total new listings* | Median Value | Total number currently listed |
|-----------------|---------------------|--------------|----------------------------------|
| 5,877 | 269 | \$1,177,406 | 56 |
| 288 | 14 | \$723,170 | 6 |

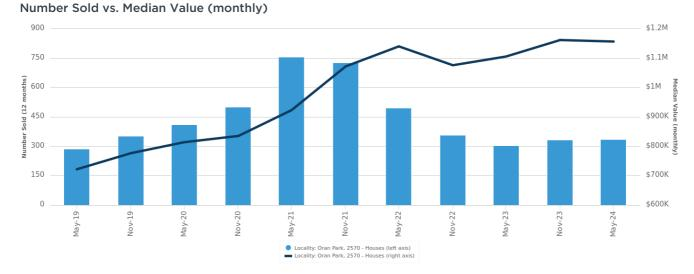
*Total number of unique properties listed for sale over the past 12 months.

02 September 2024

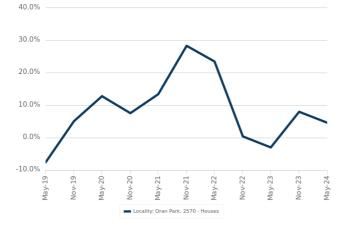
SUBURB REPORT Oran Park NSW 2570



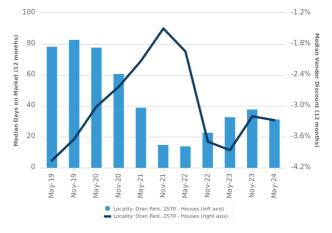
Houses: For Sale

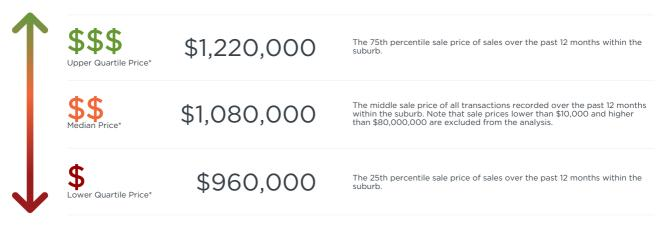


Change in Median Value



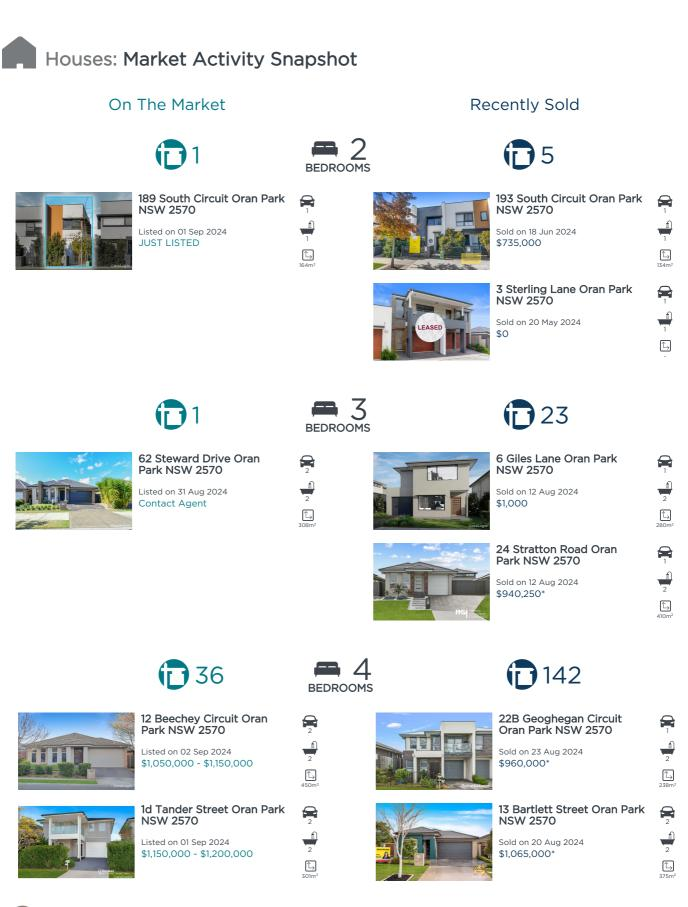
Median Days on Market vs. Median Vendor Discount





*Statistics are calculated over a rolling 12 month period

02 September 2024



= number of houses currently On the Market or Sold within the last 6 months

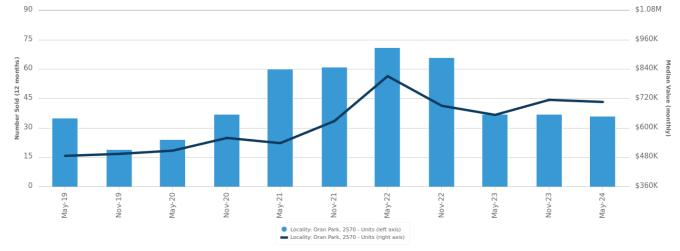
*Agent advised

02 September 2024

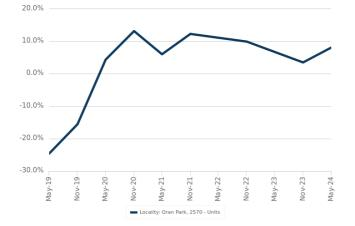


Units: For Sale

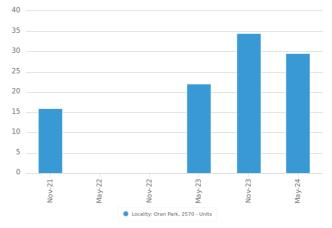




Change in Median Value



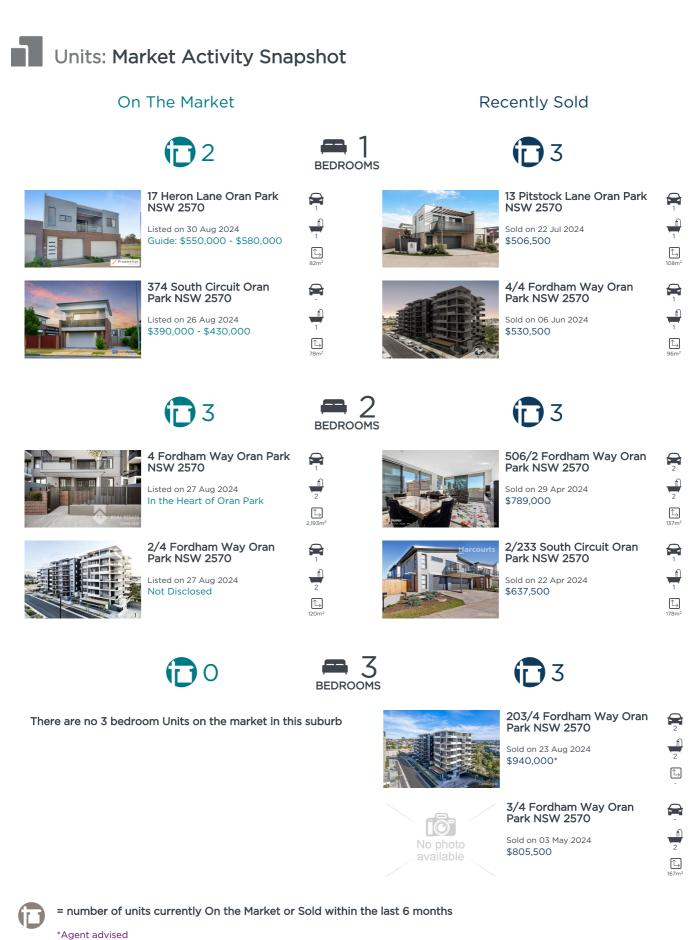
Median Days on Market vs. Median Vendor Discount



| | \$\$\$ Upper Quartile Price* | \$923,125 | The 75th percentile sale price of sales over the past 12 months within the suburb. |
|--|--|-----------|--|
| | Median Price* | \$870,000 | The middle sale price of all transactions recorded over the past 12 months within the suburb. Note that sale prices lower than \$10,000 and higher than \$80,000,000 are excluded from the analysis. |
| | Lower Quartile Price* | \$658,939 | The 25th percentile sale price of sales over the past 12 months within the suburb. |

*Statistics are calculated over a rolling 12 month period

02 September 2024



Agent advised

02 September 2024

SUBURB REPORT Oran Park NSW 2570



Nov-22-

May-23

Nov-23

24

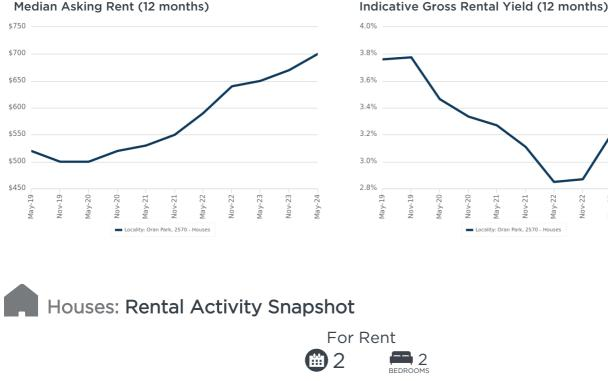
Ma y-

22

May-

Nov-21

Houses: For Rent



36a Garnsey Way Oran Park NSW 2570 59 Thompson Road Oran A Park NSW 2570 T 1 Listed on 27 Aug 2024 Listed on 29 Aug 2024 \$490/W \$670/W $\widehat{\square}$ $\widehat{}$ **-**3 **())** 3 37 Ducros Street Oran Park 8 Laura Street Oran Park Ŗ NSW 2570 NSW 2570 2 2 Listed on 31 Aug 2024 Listed on 31 Aug 2024 \$700/W \$700/W $\widehat{\bot}$ $\widehat{\ }$ 20 **a** 4 BEDROOMS 25 Franklin Grove Oran 30a Chesham Avenue Oran Park NSW 2570 Park NSW 2570 2 3 Listed on 01 Sep 2024 Listed on 01 Sep 2024 \$720/W \$775/W $\widehat{\ }$ \uparrow

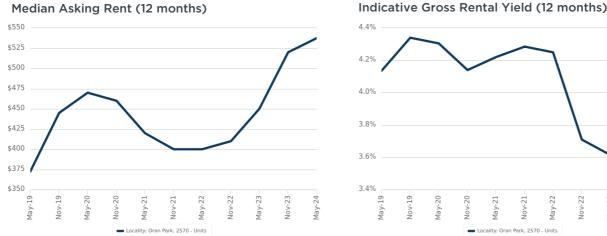
= number of houses observed as On the Market for Rent within the last month

02 September 2024

SUBURB REPORT Oran Park NSW 2570

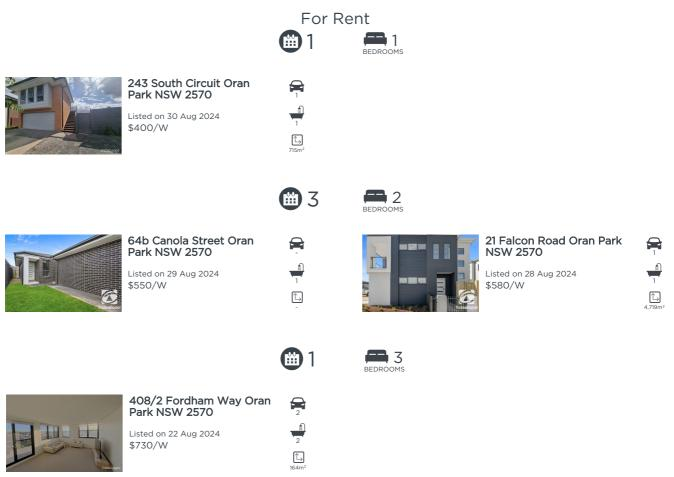


Units: For Rent



4.4% 4.2% 4.0% 3.8% 3.6% 3.4% Nov-19-19-May-20-Nov-20-May-22-May-23-May-24-May-21-Nov-21-Nov-22-Nov-23-Ma y-Park, 2570 - Units ocality: Oran

Units: Rental Activity Snapshot



= number of units observed as On the Market for Rent within the last month

02 September 2024



DISCLAIMER

Copyright

This publication reproduces materials and content owned or licenced by CoreLogic and may include data, statistics, estimates, indices, photographs, maps, tools, calculators (including their outputs), commentary, reports and other information (CoreLogic Data).

CoreLogic Standard Disclaimer

The CoreLogic Data provided in this publication is of a general nature and should not be construed as specific advice or relied upon in lieu of appropriate professional advice.

While CoreLogic uses commercially reasonable efforts to ensure the CoreLogic Data is current, CoreLogic does not warrant the accuracy, currency or completeness of the CoreLogic Data and to the full extent permitted by law excludes liability for any loss or damage howsoever arising (including through negligence) in connection with the CoreLogic Data.

This publication contains data and statistics provided by the Australian Bureau of Statistics, available at http://www.abs.gov.au/ and reproduced under Creative Commons Attribution 2.5 http://creativecommons.org/licenses/by/2.5/au/legalcode.

Mapping Data

A map showing an area or boundaries of a property is indicative only and may not be complete or accurate.

State and Territory Data

Contains property sales information provided under licence from the Land and Property Information ("LPI"). RP Data Pty Ltd trading as CoreLogic is authorised as a Property Sales Information provider by the LPI.

If you have any questions or concerns about the information in this report, please contact our customer care team.

Within Australia: 1300 734 318 Outside Australia: (+61) 7 3114 9999 Email us:customercare@corelogic.com.au