

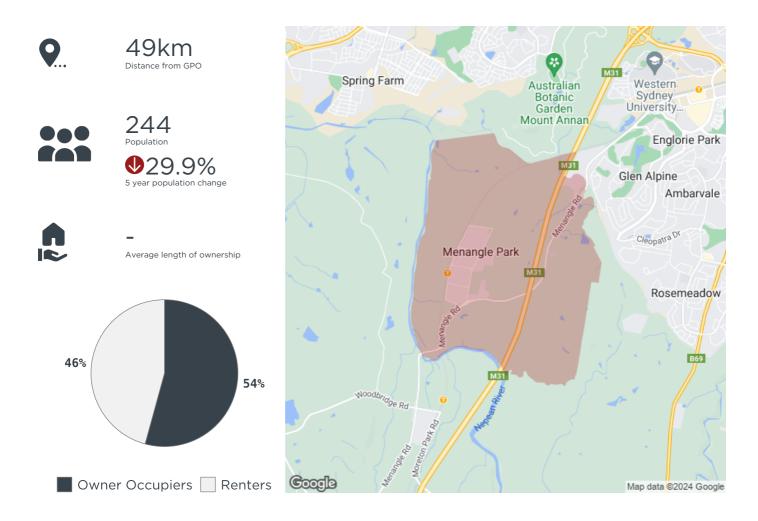
Menangle Park NSW 2563

Email: steve.diggins@professionalsnarellan.com.au

Phone: 02 4623 0380







The size of Menangle Park is approximately 13.3 square kilometres. It has 2 parks covering nearly 0.3% of total area. The population of Menangle Park in 2011 was 348 people. By 2016 the population was 244 showing a population decline of 29.9% in the area during that time. The predominant age group in Menangle Park is 10-19 years. Households in Menangle Park are primarily couples with children and are likely to be repaying \$1400 - \$1799 per month on mortgage repayments. In general, people in Menangle Park work in a community and personal service occupation. In 2011, 55.7% of the homes in Menangle Park were owner-occupied compared with 51.8% in 2016. Currently the median sales price of houses in the area is \$1,000,000.

Total dwellings	Total new listings*	Median Value	Total number currently listed
292	29	\$1,072,779	14
6	1	\$689,474	O

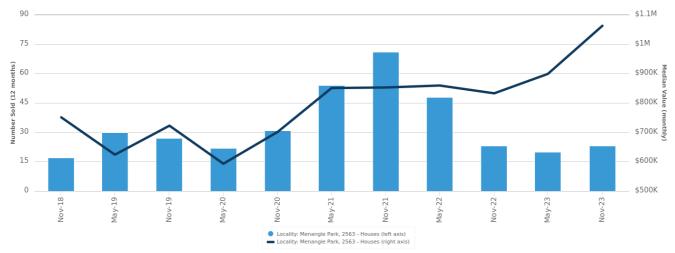
<sup>\*</sup>Total number of unique properties listed for sale over the past 12 months.



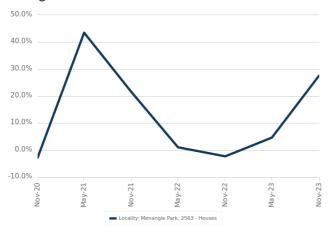


### Houses: For Sale

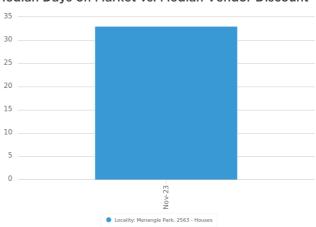
### Number Sold vs. Median Value (monthly)



### Change in Median Value



### Median Days on Market vs. Median Vendor Discount





\$\$\$

\$1,320,000

The 75th percentile sale price of sales over the past 12 months within the suburb.

\$\$ Median Price\*

\$1,000,000

The middle sale price of all transactions recorded over the past 12 months within the suburb. Note that sale prices lower than \$10,000 and higher than \$80,000,000 are excluded from the analysis.

\$
Lower Quartile Price\*

\$557,500

The 25th percentile sale price of sales over the past 12 months within the suburb.

<sup>\*</sup>Statistics are calculated over a rolling 12 month period





### Houses: Market Activity Snapshot

On The Market

Recently Sold







There are no 2 bedroom Houses on the market in this suburb 
There are no recently sold 2 bedroom Houses in this suburb







There are no 3 bedroom Houses on the market in this suburb 
There are no recently sold 3 bedroom Houses in this suburb







There are no 4 bedroom Houses on the market in this suburb



46 Merman Street Menangle Park NSW 2563





66 Mount Pleasant Drive Menangle Park NSW 2563 Sold on 27 Nov 2023





\$1,180,000



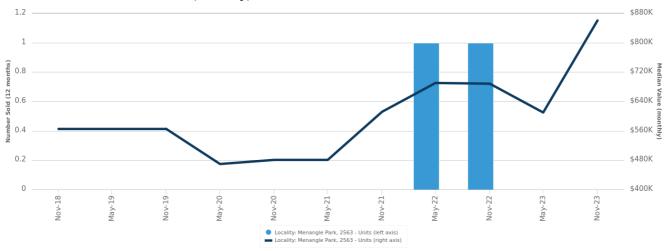


= number of houses currently On the Market or Sold within the last 6 months

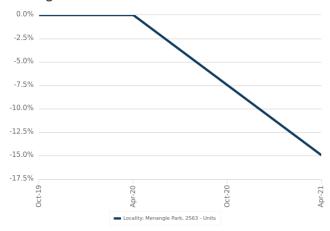


### **Units: For Sale**

### Number Sold vs. Median Value (monthly)



### Change in Median Value







# Units: Market Activity Snapshot

On The Market

Recently Sold







There are no 1 bedroom Units on the market in this suburb

There are no recently sold 1 bedroom Units in this suburb







There are no 2 bedroom Units on the market in this suburb

There are no recently sold 2 bedroom Units in this suburb







There are no 3 bedroom Units on the market in this suburb

There are no recently sold 3 bedroom Units in this suburb



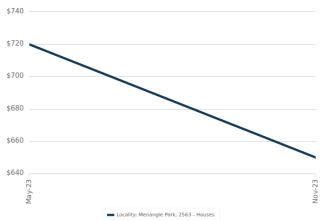
= number of units currently On the Market or Sold within the last 6 months



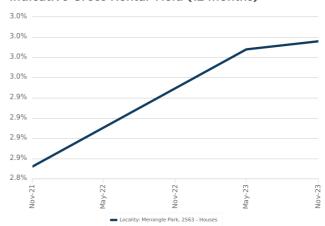


### Houses: For Rent





#### Indicative Gross Rental Yield (12 months)





### Houses: Rental Activity Snapshot

### For Rent







5 Eurythmic Street Menangle Park NSW 2563

Listed on 21 Dec 2023 \$670/W











232 Racecourse Avenue Menangle Park NSW 2563

Listed on 22 Nov 2023 \$520/W











17 Halwes Avenue Menangle Park NSW 2563

Listed on 29 Dec 2023 \$730/W







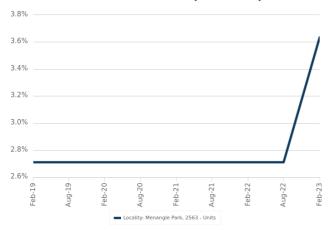
= number of houses observed as On the Market for Rent within the last month





### **Units: For Rent**

### Indicative Gross Rental Yield (12 months)





## Units: Rental Activity Snapshot

For Rent





There are no 1 bedroom Units for rent in this suburb







There are no 2 bedroom Units for rent in this suburb







There are no 3 bedroom Units for rent in this suburb



= number of units observed as On the Market for Rent within the last month



### **DISCLAIMER**

#### Copyright

This publication reproduces materials and content owned or licenced by CoreLogic and may include data, statistics, estimates, indices, photographs, maps, tools, calculators (including their outputs), commentary, reports and other information (CoreLogic Data).

#### CoreLogic Standard Disclaimer

The CoreLogic Data provided in this publication is of a general nature and should not be construed as specific advice or relied upon in lieu of appropriate professional advice.

While CoreLogic uses commercially reasonable efforts to ensure the CoreLogic Data is current, CoreLogic does not warrant the accuracy, currency or completeness of the CoreLogic Data and to the full extent permitted by law excludes liability for any loss or damage howsoever arising (including through negligence) in connection with the CoreLogic Data.

This publication contains data and statistics provided by the Australian Bureau of Statistics, available at http://www.abs.gov.au/ and reproduced under Creative Commons Attribution 2.5 http://creativecommons.org/licenses/by/2.5/au/legalcode.

#### **Mapping Data**

A map showing an area or boundaries of a property is indicative only and may not be complete or accurate.

#### State and Territory Data

Contains property sales information provided under licence from the Land and Property Information ("LPI"). RP Data Pty Ltd trading as CoreLogic is authorised as a Property Sales Information provider by the LPI.

If you have any questions or concerns about the information in this report, please contact our customer care team.

Within Australia: 1300 734 318 Outside Australia: (+61) 7 3114 9999 Email us:customercare@corelogic.com.au