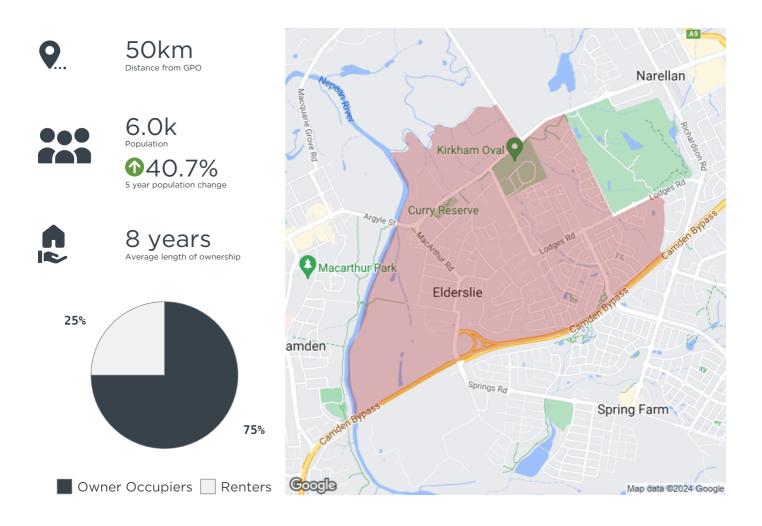
# **SUBURB** REPORT

## Professionals

## Elderslie NSW 2570

CoreLogic<sup>®</sup>

Email: steve.diggins@professionalsnarellan.com.au Phone: 02 4623 0380



The size of Elderslie is approximately 5.1 square kilometres. It has 17 parks covering nearly 9% of total area. The population of Elderslie in 2011 was 4,252 people. By 2016 the population was 5,981 showing a population growth of 40.7% in the area during that time. The predominant age group in Elderslie is 0-9 years. Households in Elderslie are primarily couples with children and are likely to be repaying \$1800 - \$2399 per month on mortgage repayments. In general, people in Elderslie work in a professional occupation. In 2011, 76.5% of the homes in Elderslie were owner-occupied compared with 73.7% in 2016. Currently the median sales price of houses in the area is \$950,000.

Total dwellings	Total new listings*	Median Value	Total number currently listed
2,419	99	\$1,023,394	31
75	1	\$765,432	0

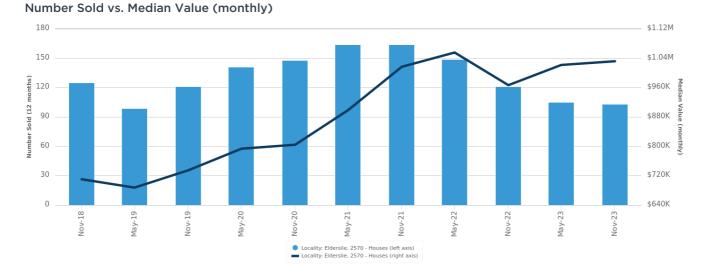
\*Total number of unique properties listed for sale over the past 12 months.

#### 04 March 2024

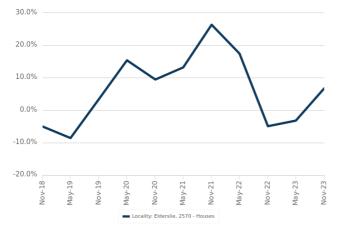
## SUBURB REPORT Elderslie NSW 2570



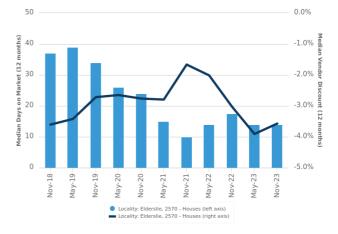
Houses: For Sale

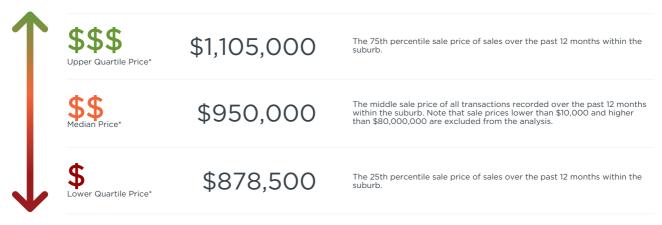


Change in Median Value



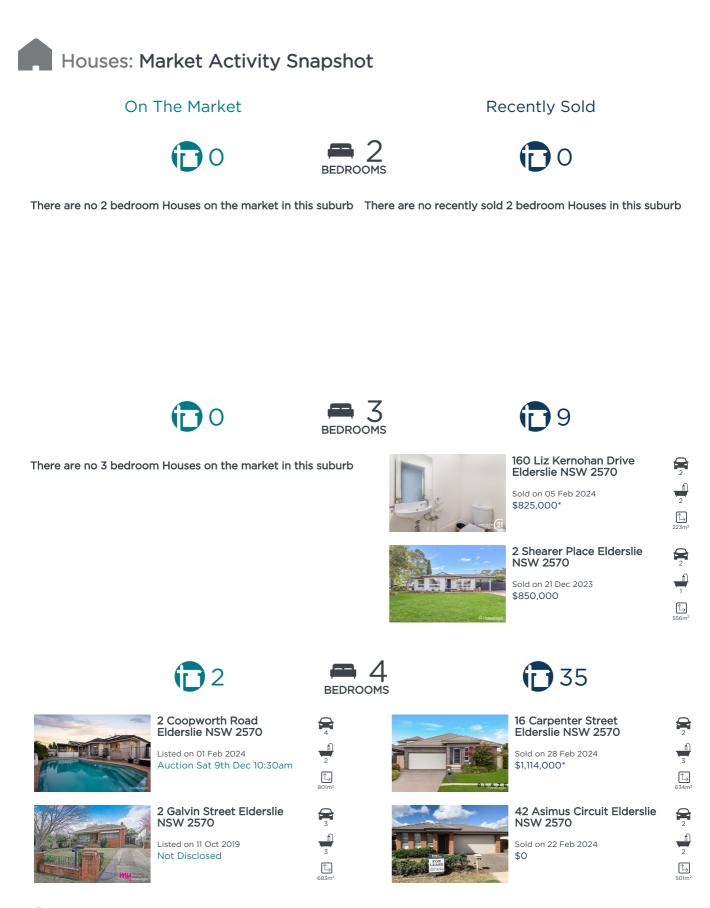
Median Days on Market vs. Median Vendor Discount





\*Statistics are calculated over a rolling 12 month period

04 March 2024



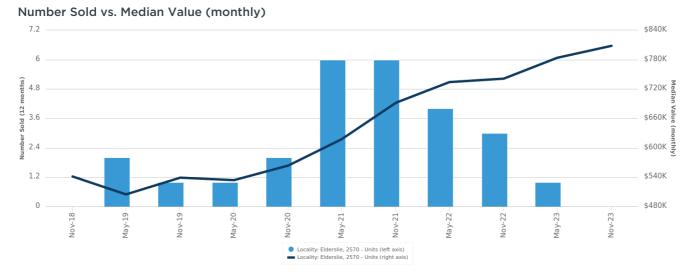
= number of houses currently On the Market or Sold within the last 6 months

\*Agent advised

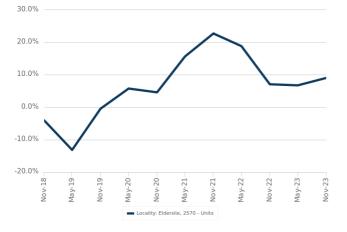
#### 04 March 2024



Units: For Sale



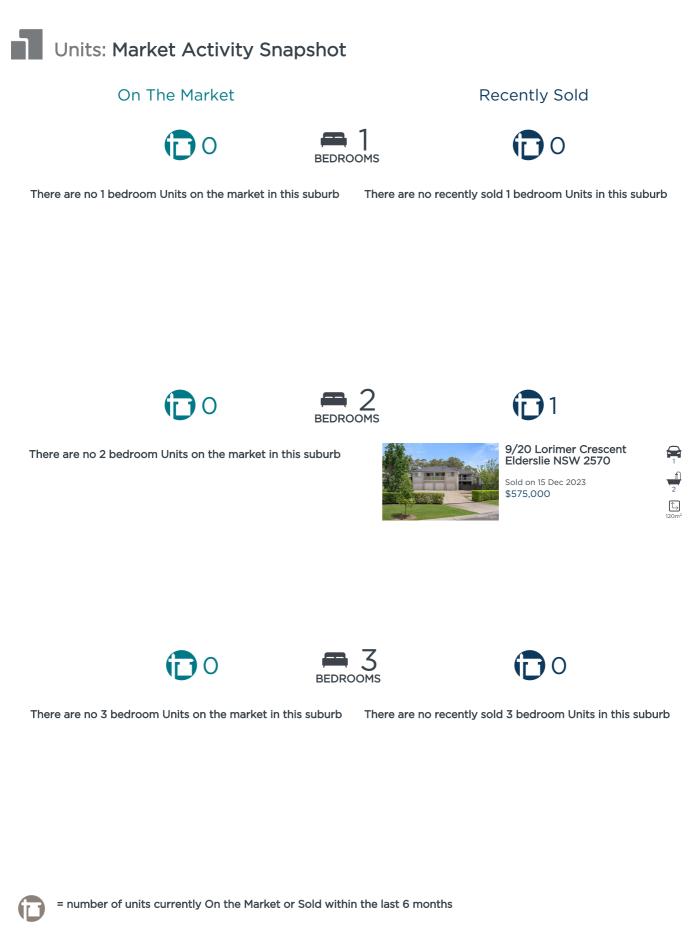
Change in Median Value



$\uparrow$	<b>\$\$\$</b> Upper Quartile Price*	\$412,500	The 75th percentile sale price of sales over the past 12 months within the suburb.
	Median Price*	\$409,000	The middle sale price of all transactions recorded over the past 12 months within the suburb. Note that sale prices lower than \$10,000 and higher than \$80,000,000 are excluded from the analysis.
$\downarrow$	S Lower Quartile Price*	\$385,000	The 25th percentile sale price of sales over the past 12 months within the suburb.

\*Statistics are calculated over a rolling 12 month period

04 March 2024

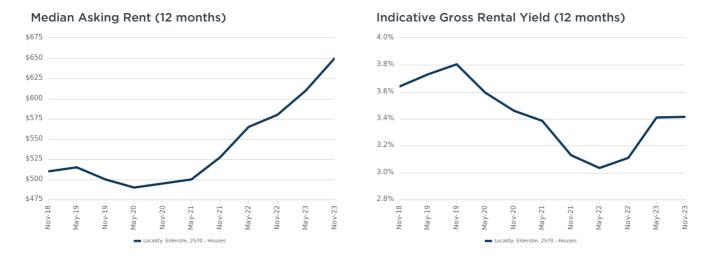


04 March 2024

## SUBURB REPORT Elderslie NSW 2570



## Houses: For Rent



## Houses: Rental Activity Snapshot



There are no 2 bedroom Houses for rent in this suburb

	<b>3</b>	BEDROOMS		
<b>168 Liz Kernohan Drive Elderslie NSW 2570</b> Listed on 01 Mar 2024 \$650/W	2 2 1 2 224m <sup>2</sup>		7 Templeton Road Elderslie NSW 2570 Listed on 01 Mar 2024 \$680/W	1 1 1 626m <sup>2</sup>
	6	BEDROOMS		
10 Anvil Avenue Elderslie NSW 2570			9 Casimer Avenue Elderslie NSW 2570	2
Listed on 04 Mar 2024 \$795/W	3 511m <sup>2</sup>		Listed on 04 Mar 2024 \$720/W	2 (1) (2) (2) (2) (2) (2) (2) (2) (2) (2) (2



= number of houses observed as On the Market for Rent within the last month

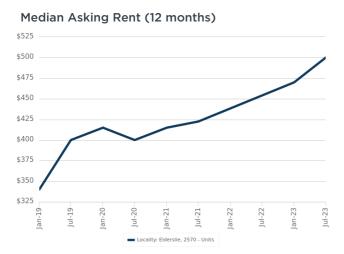
04 March 2024

SUBURB REPORT Elderslie NSW 2570





## Units: For Rent



4.6% 4.4% 4.2% 4.0% 3.8% 3.6% Jan-19-Jul-19-Jan-20-Jan-22 -Jan-23-Jan-21-Jul-20 Jul-22 Jul-23 Jul-21 Locality: Elderslie, 2570 - Units

Indicative Gross Rental Yield (12 months)

٦

## Units: Rental Activity Snapshot



There are no 1 bedroom Units for rent in this suburb





There are no 2 bedroom Units for rent in this suburb





There are no 3 bedroom Units for rent in this suburb

= number of units observed as On the Market for Rent within the last month

04 March 2024



## DISCLAIMER

#### Copyright

This publication reproduces materials and content owned or licenced by CoreLogic and may include data, statistics, estimates, indices, photographs, maps, tools, calculators (including their outputs), commentary, reports and other information (CoreLogic Data).

#### CoreLogic Standard Disclaimer

The CoreLogic Data provided in this publication is of a general nature and should not be construed as specific advice or relied upon in lieu of appropriate professional advice.

While CoreLogic uses commercially reasonable efforts to ensure the CoreLogic Data is current, CoreLogic does not warrant the accuracy, currency or completeness of the CoreLogic Data and to the full extent permitted by law excludes liability for any loss or damage howsoever arising (including through negligence) in connection with the CoreLogic Data.

This publication contains data and statistics provided by the Australian Bureau of Statistics, available at http://www.abs.gov.au/ and reproduced under Creative Commons Attribution 2.5 http://creativecommons.org/licenses/by/2.5/au/legalcode.

#### Mapping Data

A map showing an area or boundaries of a property is indicative only and may not be complete or accurate.

#### State and Territory Data

Contains property sales information provided under licence from the Land and Property Information ("LPI"). RP Data Pty Ltd trading as CoreLogic is authorised as a Property Sales Information provider by the LPI.

If you have any questions or concerns about the information in this report, please contact our customer care team.

Within Australia: 1300 734 318 Outside Australia: (+61) 7 3114 9999 Email us:customercare@corelogic.com.au